



Part 3 – Layered metamorphosed sedimentary rock worldwide



End Time Issue Ministries

Dr James A Robertson PrEng

Sedimentary rocks are widely occurring



- Beautiful mountain scenes
- > All over the world
- Mostly
 metamorphosed
 sedimentary
 rocks



Throughout South Africa Witwatersrand Series Northcliff – Johannesburg






Throughout South Africa Table Mountain - Cape Town






Throughout South Africa Cathedral Peak – KwaZulu-Natal






Throughout South Africa Stormberg – Barkly East Eastern Cape





Throughout South Africa Hex River Mountains – Western Cape




Throughout South Africa Cape Point – Western Cape





Throughout South Africa Cederberg Kloof -- Magaliesberg





Throughout South Africa Drakensberg - Clarens Orange Free State






Throughout South Africa Witwatersrand Series Alberton





Throughout South Africa Blyde River Canyon Limpopo Province





Throughout South Africa Fish River Canyon Namibia





Throughout South Africa Karoo Sedimentary Basin Covers a large part of the country



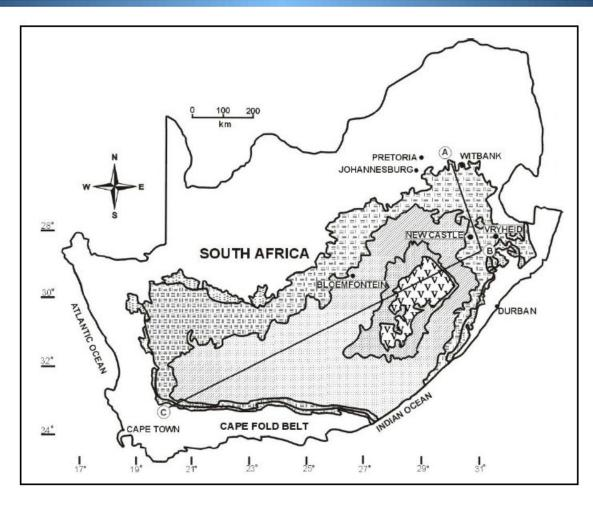
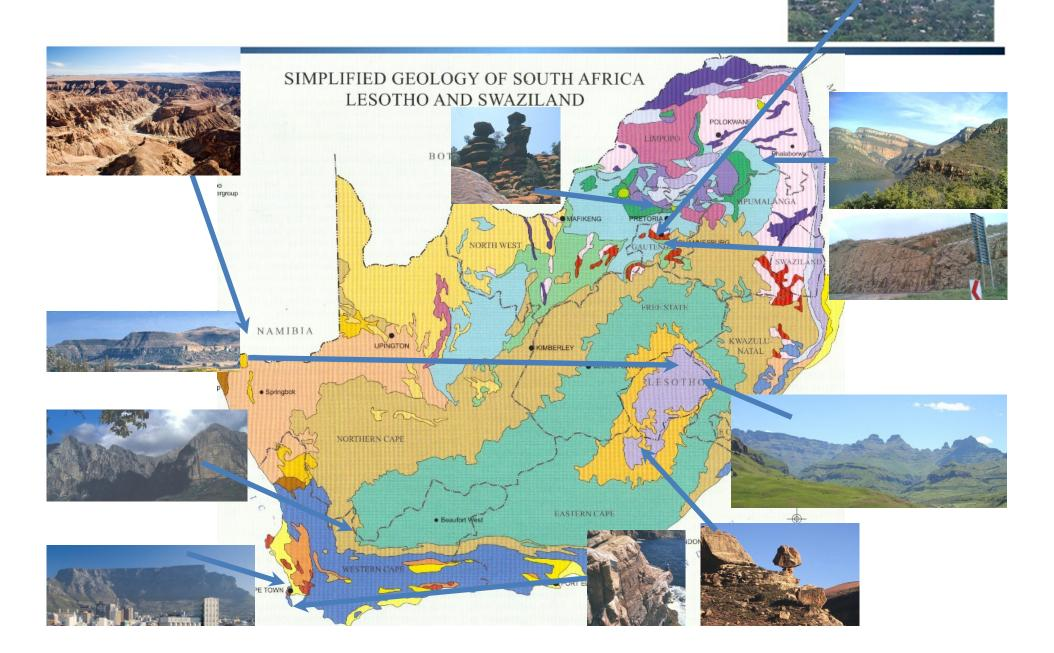


Figure 1.2: A) Plan view of the Karoo basin showing the stratigraphy of the Karoo Supergroup (after Cadle et al., 1990).

And MANY other places in South Africa



All over the World Victoria Falls – Zimbabwe -- Africa





All over the World Niagara Falls - USA - Canada






All over the World Corinth Canal -- Greece





All over the World Grand Canyon -- USA






All over the World Karmataka -- India





All over the World Ayers Rock -- Australia





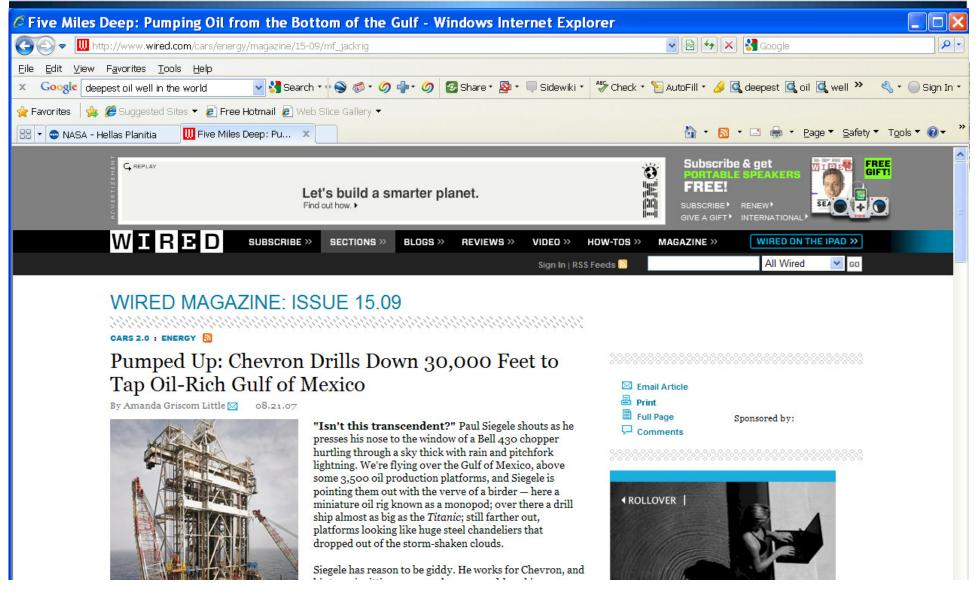
All over the World Shetland Islands





All over the World Deepest oil well in Gulf of Mexico 10,000 meters – sedimentary deposits





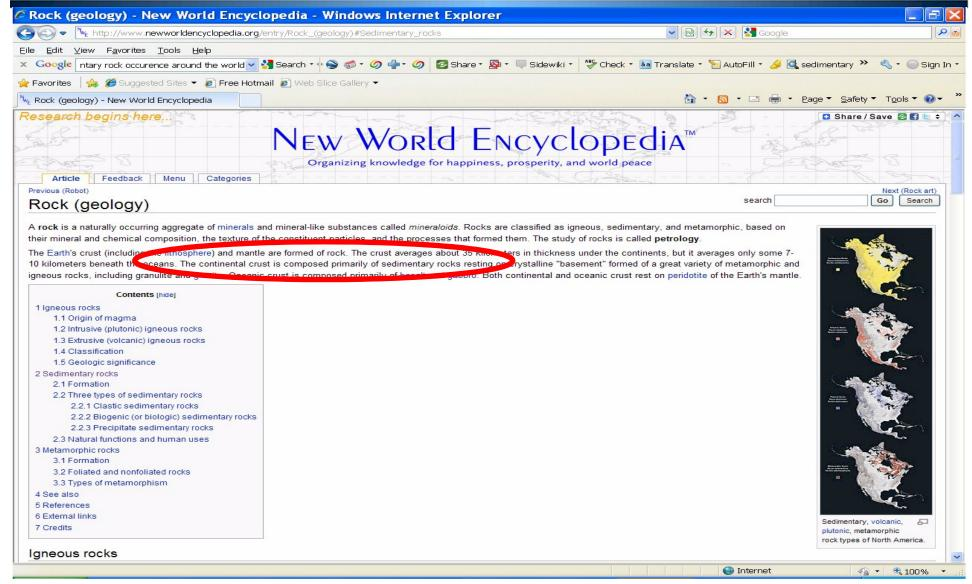
All over the World Deepest oil well in Gulf of Mexico 10,000 meters – sedimentary deposits





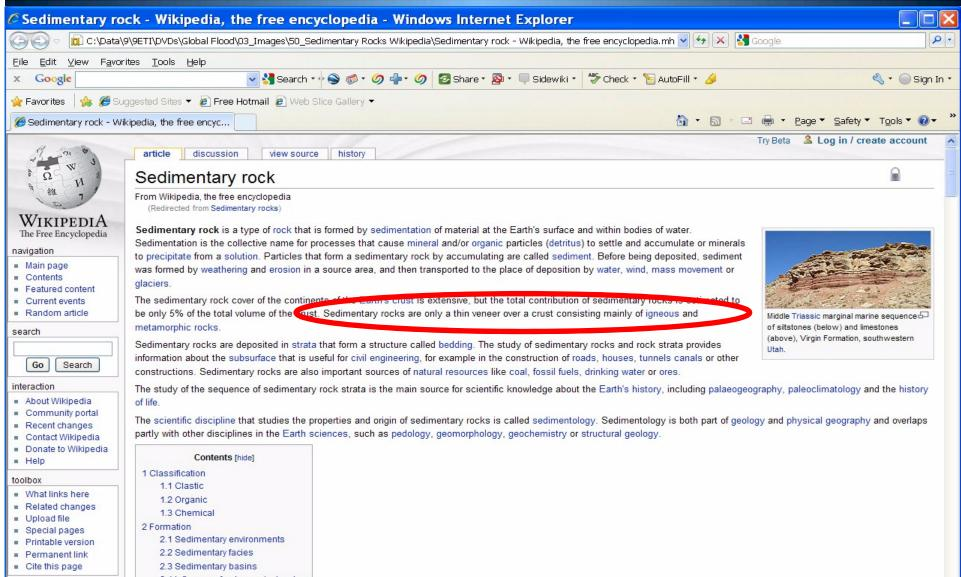
"The continental crust is composed primarily of sedimentary rocks" - New World Encyclopedia





"Sedimentary rocks are ... a thin veneer" -- Wikipedia





No evidence of a basin or edge deposits




- Sedimentary rocks cover most of the earth's continents
- > There is little or no evidence of basin edges
- "basins" overlap horizontally and vertically
- > Depth runs to as much as 10,000 meters
- ➤ The magnitude of material is consistent with a global hydraulic event "flood" or inundation with a global sea

Uniform grain size and then suddenly boulders and pebbles



- Grain size is uniform over large areas
- Different layers can have widely differing grain sizes
- Large boulders have been transported in some instances

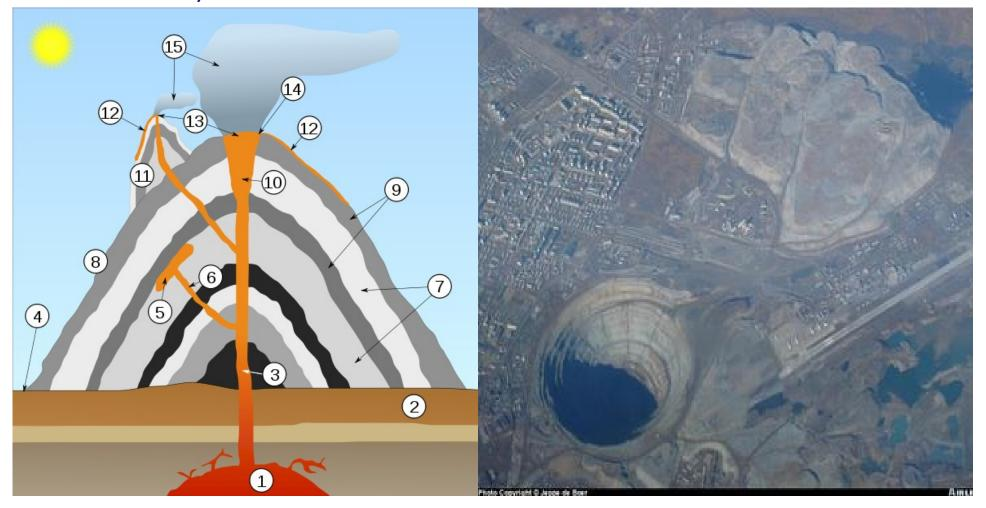




Also volcanic pipes with no volcano



Diamonds are found in volcanic pipes where the volcano has been cut away



Sedimentary rocks



- Frequently but NOT ALWAYS metamorphosed
- Associated with large waterfalls
- Now visible at a site near you or perhaps all around you?



Massive wave action can move huge volumes of material very rapidly



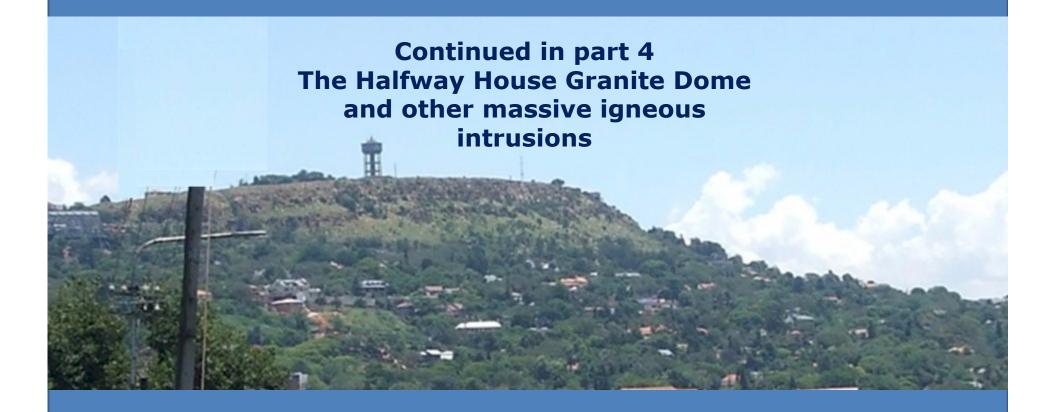




Summing up



- Huge areas of sedimentary rocks
- All over the world
- Requires massive water extent, depth and velocity
- Overlain with massive amounts of material that has disappeared in order to apply the required pressure
- Not a small local inland sea or even a large one
- A massive global hydraulic event the only plausible explanation?
- Where did the water come from and where has it gone?
- Does it matter? Why?



Contact me <u>James@ETI-Ministries.org</u> Website <u>www.ETI-Ministries.org</u>